

Technical Coordinating Committee

February 8, 2024 - 11:00 A.M., Hybrid Meeting via Zoom or at Land of Sky Regional Council

Login: https://us06web.zoom.us/j/88605508554

Meeting ID: 88605508554 Call-In: 13017158592

	Agenda	
1.	WELCOME AND HOUSEKEEPING (10 min)	
	A. Welcome and Introductions	Autumn Radcliff
2.	PUBLIC COMMENT	
	ADDROVAL OF ACTURA A CONCENT ACTURA	A (D) !!!!
3.	APPROVAL OF AGENDA & CONSENT AGENDA	Autumn Radcliff
	A. January, 2024 TCC Meeting Minutes	
	B. FY 2024 UPWP Amendments	
4.	BUSINESS (15-30 min)	
	A. Safety Performance Targets	MPO Staff
	B. Amendments to the 2024-2033 Transportation Improvement Program (TIP	MPO Staff
5.	INFORMATIONAL ITEMS (15-30 min)	
	A. WNC Passenger Rail Update	Eddie McFalls, NCDOT
	B. Division 13 Project Milestones for 2024	Hannah Smith, NCDOT
6.	REGULAR UPDATES (15 min)	
О.		Manda Dayna ar Dasimas
	•	Wanda Payne or Designee Daniel Sellers
	B. Transportation Planning Branch	Suzette Morales
	C. FHWA/FTA Updates	
	D. NCDOT IMD Udpates	Alexius Farris
	E. Subcommittee/Workgroup Reports, Staff Updates, and Housekeeping	MPO Staff
	F. Legislative Updates	MPO Staff
7.	ANNOUNCEMENTS, NEWS, SPECIAL UPDATES (5 min)	
8.	TOPICS FOR NEXT MEETING (February 8th)	
9.	PUBLIC COMMENT	
10.	ADJOURNMENT	



Technical Coordinating Committee

Item 3:

Consent Agenda

Item 3A: January, 2024 TCC Meeting Minutes **Item 3B**: FY 2024 UPWP Amendments



Item 3A:

January, 2024 Meeting Minutes

Available here: https://frenchbroadrivermpo.org/wp-

content/uploads/2024/02/2024 01 11 DRAFT.MPO .TCC .Minutes.pdf



Item 3B:

FY 2024 Unified Planning Work Program (UPWP) Amendments

What is the Unified Planning Work Program (UPWP)?

The UPWP is a federally mandated document for MPO's to produce that serves the MPO's budget. This includes line items of work for MPO staff, planning work planned by the region's designated recipient for FTA 5303 Metropolitan Planning Funds (City of Asheville), as well as studies being carried out using federal planning funds, and any programmatic support or planning being funded by FTA 5307 Support.

Proposed Amendments:

 Change the "Buncombe County Multimodal Master Plan" to the "Buncombe County Pedestrian Plan"

The amendments will change the scope to make the project more focused on the pedestrian realm.



Item 4A:

Safety Performance Targets

Effective April 14, 2016, the Federal Highway Administration (FHWA) established five highway safety performance measures in accord with regulations set forth in the Federal MAP-21 and FAST Act transportation funding bills. These performance measures are:

- 1. Number of fatalities:
- 2. Rate of fatalities per 100 million vehicle miles traveled;
- 3. Number of serious injuries;
- 4. Rate of serious injuries per 100 million vehicle miles traveled; and
- 5. Number of combined non-motorized fatalities and non-motorized serious injuries.

These targets are established annually, are based on 5 year rolling averages, and are for calendar years. North Carolina state targets are set in agreement with our Strategic Highway Safety Plan (SHSP) goals. The SHSP goals are developed through collaborative efforts of a diverse group of stakeholders including state, regional, and local partners (including MPOs). The goal of the most recent (2019) SHSP is to reduce fatalities and serious injuries by half by 2035, moving towards zero by 2050.

2024 state safety performance targets were submitted to FHWA on August 31st, as required, with the submission of the annual Highway Safety Improvement Program (HSIP) report. These targets reflect the 2019 SHSP goal to reduce fatalities and serious injuries by half by 2035, moving towards zero by 2050. The calculated targets are shown in the table below.

Performance Measure	CY 2024
Number of Fatalities	1,151.7
Rate of Fatalities	0.967
Number of Serious Injuries	3,312.1
Rate of Serious Injuries	2.767
Number of Non-Motorized Fatalities & Serious Injuries	451.1



French Broad River MPO 2024 Safety Performance Targets

Year	Fatalities (5 Year Average)	Fatality Rate (5 Year Average)	Serious Injuries (5 Year Average)	Serious Injury Rate (5 Year Average)	Non-motorized Fatalities and Serious Injuries (5 Year Average)
2008 - 2012	44.0	1.000	113.4	2.578	16.4
2009 - 2013	45.0	1.012	101.6	2.289	15.6
2010 - 2014	46.8	1.042	89.6	2.003	15.6
2011 - 2015	46.8	1.030	81.8	1.809	15.6
2012 - 2016	46.0	0.993	74.0	1.599	16.0
2013 - 2017	50.0	1.052	84.4	1.751	15.2
2014 - 2018	52.2	1.076	102.0	2.067	17.2
2015 - 2019	51.0	1.029	116.8	2.327	17.6
2016 - 2020	49.4	0.999	128.4	2.593	18.6
2017 - 2021	50.6	1.014	136.8	2.743	19.6
2018 - 2022	50.6	1.021	137.8	2.782	19.0
2024 Target*	42.0	0.841	103.0	2.041	14.5

FBRMPO Options:

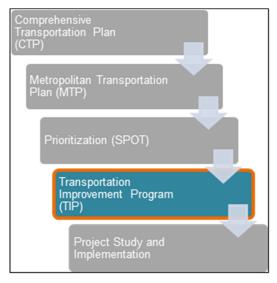
- 1. Adopt targets defined by the State's methodology (Staff Recommendation)
- 2. Use a different methodology and define our own targets

Action: Recommend adoption of FBRMPO 2024 Safety Performance Targets



Item 4B:

Amendments to the 2024-2033 Transportation Improvement Program (TIP)



What is the Transportation Improvement Program (TIP)?

The Transportation Improvement Program (TIP) is our region's document that reflects planned transportation investments over a ten-year period. The TIP describes each project, a schedule for implementation, funding sources, and estimated costs. Current items are for modification of existing projects.

Amendments Summary

The "heavy hitter" of this round of amendments is significant cost increases to sections B & D of the I-26 Connector Project (I-2513). In preparation for these projects to let, cost

estimates have updated, with roughly a \$200 million increase for I-2513B and a roughly \$30 million increase for I-2513D. Beyond this, there are some project delays including the construction funding for the Town Branch Greenway (U-5019A) from 2024 to 2025, construction funding for Livingston St complete streets improvements (U-5019D) from 2023 to 2026, and construction funding for Craven St bridge improvements (U-5019E) delayed from 2025 to 2027. There have also been project delays for a handful of pavement rehabilitation projects on I-40, I-240, and I-26 to balance the interstate maintenance program. /

Action: Recommend adoption of amendments to the 2024-2033 Transportation Improvement Program (TIP) to the Board.

Project Overview

17 Projects Listed

BL-0076 - US 70 TO NORTH OF THE VA HOSPITAL DRIVEWAY. CONSTRUCT SIDEWALK AND CROSSING IMPROVEMENTS.

PROJECT TYPE BIKE/PED COUNTY BUNCOMBE LEAD AGENCY DIVISION(S) NCDOT

CONSTRUCTION YEAR LOCALLY ADMINISTERED PROJECT ROUTE/ROAD NAME TOTAL LENGTH RICEVILLE ROAD 0

2025 YES

TOTAL COST PROJECT DESRIPTION US 70 TO NORTH OF THE VA HOSPITAL DRIVEWAY. CONSTRUCT SIDEWALK AND CROSSING IMPROVEMENTS. \$1,044,000

PHASE	FUND SOURCE	PRIOR	FY2024	FY2025	FY2026	FY2027	FY2028	FY2029	FY2030	FY2031	FY2032	FY2033	FUTURE	TOTAL
ENGINEERING	Transportation Alternatives Program (Direct Attributable)	-	-	\$8,000	-	-	-	-	-	-	-	-	-	\$8,000
ENGINEERING	Local	-	-	\$2,000	-	-	-	-	-	-	-	-	-	\$2,000
Total ENGINEERING		-	-	\$10,000	-	-	-	-	-	-	-	-	-	\$10,000
CONSTRUCTION	Local	-	-	\$206,000	-	-	-	-	-	-	-	-	-	\$206,000
CONSTRUCTION	Transportation Alternatives Program (Direct Attributable)	-	-	\$828,000	-	-	-	-	-	-	-	-	-	\$828,000
Total CONSTRUCTION		-	-	\$1,034,000	-	-	-	-	-	-	-	-	-	\$1,034,000
Total Programmed		-	-	\$1,044,000	-	-	-	-	-	-	-	-	-	\$1,044,000

CURRENT CHANGE REASON	Schedule / Funding / Scope- Update Data entry or typographical errors.
	Title changed from "US 70 TO NORTH OF THE VA HOSPITAL DRIVEWAY, IMPROVE SIDEWALKS," to "US 70 TO NORTH OF THE VA HOSPITAL DRIVEWAY. CONSTRUCT SIDEWALK AND CROSSING IMPROVEMENTS."
PROJECT CHANGES	Description changed from "US 70 TO NORTH OF THE VA HOSPITAL DRIVEWAY. IMPROVE SIDEWALKS." to "US 70 TO NORTH OF THE VA HOSPITAL DRIVEWAY. CONSTRUCT SIDEWALK AND CROSSING IMPROVEMENTS." Plan Revision Name changed from "October 2023 Amendments" to "February 2024 Amendment"
FUNDING CHANGES	N/A
FEDERAL PROJECT COST	Stays the same \$836,000
TOTAL PROJECT COST	Stays the same \$1,044,000



BO-2413 - DIVISION 13 PROGRAM TO UPGRADE INTERSECTIONS TO COMPLY WITH THE AMERICANS WITH DISABILITIES ACT (ADA) USING TRANSPORTATION ALTERNATIVES (TA) FU

LEAD AGENCY PROJECT TYPE COUNTY DIVISION(S) BUNCOMBE, BURKE, MADISON, MCDOWELL, MITCHELL, RUTHERFORD, YANCEY NCDOT BIKE/PED

CONSTRUCTION YEAR LOCALLY ADMINISTERED PROJECT ROUTE/ROAD NAME TOTAL LENGTH VARIOUS 2024 0

TOTAL COST

PROJECT DESRIPTION
DIVISION 13 PROGRAM TO UPGRADE INTERSECTIONS TO COMPLY WITH THE AMERICANS WITH
DISABILITIES ACT (ADA) USING TRANSPORTATION ALTERNATIVES (TA) FUNDS. \$5,500,000

PHASE	FUND SOURCE	PRIOR	FY2024	FY2025	FY2026	FY2027	FY2028	FY2029	FY2030	FY2031	FY2032	FY2033	FUTURE	TOTAL
ENGINEERING	Transportation Alternatives Program (Uncategorized)	-	\$80,000	\$80,000	\$80,000	\$80,000	\$80,000	-	-	-	-	-	-	\$400,000
ENGINEERING	State	-	\$20,000	\$20,000	\$20,000	\$20,000	\$20,000	-	-	-	-	-	-	\$100,000
Total ENGINEERING		-	\$100,000	\$100,000	\$100,000	\$100,000	\$100,000	-	-	-	-	-	-	\$500,000
CONSTRUCTION	State	-	\$200,000	\$200,000	\$200,000	\$200,000	\$200,000	-	-	-	-	-	-	\$1,000,000
CONSTRUCTION	Transportation Alternatives Program (Uncategorized)	-	\$800,000	\$800,000	\$800,000	\$800,000	\$800,000	-	-	-	-	-	-	\$4,000,000
Total CONSTRUCTION		-	\$1,000,000	\$1,000,000	\$1,000,000	\$1,000,000	\$1,000,000	-	-	-	-	-	-	\$5,000,000
Total Programmed		-	\$1,100,000	\$1,100,000	\$1,100,000	\$1,100,000	\$1,100,000	-	-	-	-	-	-	\$5,500,000

CURRENT CHANGE REASON	Schedule / Funding / Scope- Update Change in project cost beyond a predetermined threshold
PROJECT CHANGES	Plan Revision Name changed from "24-33 Adoption" to "February 2024 Amendment"
	Transportation Alternatives Program (Uncategorized)
	+ Increase funds in FY 2024 in ENG from \$0 to \$80,000
	+ Increase funds in FY 2025 in ENG from \$0 to \$80,000
	+ Increase funds in FY 2026 in ENG from \$0 to \$80,000
	+ Increase funds in FY 2027 in ENG from \$0 to \$80,000
	+ Increase funds in FY 2028 in ENG from \$0 to \$80,000
FUNDING CHANGES	State
	+ Increase funds in FY 2024 in ENG from \$0 to \$20,000
	+ Increase funds in FY 2025 in ENG from \$0 to \$20,000
	+ Increase funds in FY 2026 in ENG from \$0 to \$20,000
	+ Increase funds in FY 2027 in ENG from \$0 to \$20,000
	+ Increase funds in FY 2028 in ENG from \$0 to \$20,000
FEDERAL PROJECT COST	Increased from \$4,000,000 to \$4,400,000 (10.0%)
TOTAL PROJECT COST	Increased from \$5,000,000 to \$5,500,000 (10.0%)

BO-2414 - DIVISION 14 PROGRAM TO UPGRADE INTERSECTIONS TO COMPLY WITH THE AMERICANS WITH DISABILITIES ACT (ADA) USING TRANSPORTATION ALTERNATIVES (TA) FU

LEAD AGENCY PROJECT TYPE NCDOT BIKE/PED

COUNTY

DIVISION(S) 14

CHEROKEE, CLAY, GRAHAM, HAYWOOD, HENDERSON, JACKSON, MACON, POLK, SWAIN, TRANSYLVANIA

CONSTRUCTION YEAR

LOCALLY ADMINISTERED PROJECT

ROUTE/ROAD NAME VARIOUS

TOTAL LENGTH 0

2024

TOTAL COST

PROJECT DESRIPTION

\$5,500,000

DIVISION 14 PROGRAM TO UPGRADE INTERSECTIONS TO COMPLY WITH THE AMERICANS WITH DISABILITIES ACT (ADA) USING TRANSPORTATION ALTERNATIVES (TA) FUNDS.

PHASE	FUND SOURCE	PRIOR	FY2024	FY2025	FY2026	FY2027	FY2028	FY2029	FY2030	FY2031	FY2032	FY2033	FUTURE	TOTAL
ENGINEERING	State	-	\$20,000	\$20,000	\$20,000	\$20,000	\$20,000	-	-	-	-	-	-	\$100,000
ENGINEERING	Transportation Alternatives Program (Uncategorized)	-	\$80,000	\$80,000	\$80,000	\$80,000	\$80,000	-	-	-	-	-	-	\$400,000
Total ENGINEERING		-	\$100,000	\$100,000	\$100,000	\$100,000	\$100,000	-	-	-	-	-		\$500,000
CONSTRUCTION	State	-	\$200,000	\$200,000	\$200,000	\$200,000	\$200,000	-	-	-	-	-	-	\$1,000,000
CONSTRUCTION	Transportation Alternatives Program (Uncategorized)	-	\$800,000	\$800,000	\$800,000	\$800,000	\$800,000	-	-	-	-	-	-	\$4,000,000
Total CONSTRUCTION		-	\$1,000,000	\$1,000,000	\$1,000,000	\$1,000,000	\$1,000,000	-	-	-	-	-	-	\$5,000,000
Total Programmed		-	\$1,100,000	\$1,100,000	\$1,100,000	\$1,100,000	\$1,100,000	-	-	-	-	-	-	\$5,500,000

CURRENT CHANGE REASON	Schedule / Funding / Scope- Update Change in project cost beyond a predetermined threshold
PROJECT CHANGES	Plan Revision Name changed from "24-33 Adoption" to "February 2024 Amendment"
FUNDING CHANGES	Transportation Alternatives Program (Uncategorized) + Increase funds in FY 2024 in ENG from \$0 to \$80,000 + Increase funds in FY 2025 in ENG from \$0 to \$80,000 + Increase funds in FY 2026 in ENG from \$0 to \$80,000 + Increase funds in FY 2027 in ENG from \$0 to \$80,000 + Increase funds in FY 2028 in ENG from \$0 to \$80,000 State + Increase funds in FY 2024 in ENG from \$0 to \$20,000 + Increase funds in FY 2025 in ENG from \$0 to \$20,000 + Increase funds in FY 2026 in ENG from \$0 to \$20,000 + Increase funds in FY 2027 in ENG from \$0 to \$20,000 + Increase funds in FY 2027 in ENG from \$0 to \$20,000 + Increase funds in FY 2028 in ENG from \$0 to \$20,000
FEDERAL PROJECT COST	Increased from \$4,000,000 to \$4,400,000 (10.0%)
TOTAL PROJECT COST	Increased from \$5,000,000 to \$5,500,000 (10.0%)

EB-5774A - US 19/23/70 (EXIT 25) TO THE MILLS AT RIVERSIDE. CONSTRUCT MULTI-USE PATH.

ROUTE/ROAD NAME

LEAD AGENCY PROJECT TYPE COUNTY DIVISION(S) Buncombe County BIKE/PED BUNCOMBE 13

LOCALLY ADMINISTERED PROJECT 2025

NC 251 (RIVERSIDE DRIVE) WOODFIN GREENWAY

TOTAL COST

CONSTRUCTION YEAR

PROJECT DESRIPTION
US 19/23/70 (EXIT 25) TO THE MILLS AT RIVERSIDE. CONSTRUCT MULTI-USE PATH. \$10,269,000

PHASE	FUND SOURCE	PRIOR	FY2024	FY2025	FY2026	FY2027	FY2028	FY2029	FY2030	FY2031	FY2032	FY2033	FUTURE	TOTAL
RIGHT-OF-WAY	Carbon Reduction Program - Direct Attributable (All MPOs)	-	\$1,282,000	-	-	-	-	-	-	-	-	-		- \$1,282,000
RIGHT-OF-WAY	Local	-	\$853,000	-	-	-	-	-	-	-	-	-		- \$853,000
RIGHT-OF-WAY	Transportation Alternatives Program (Direct Attributable)	-	\$2,124,000	-	-	-	-	-	-	-	-	-		- \$2,124,000
Total RIGHT-OF- WAY		-	\$4,259,000	-	-	-	-	-	-	-	-	-		- \$4,259,000
CONSTRUCTION	Surface Transportation Block Grant Program (Direct Attributable)	-	-	\$4,808,000	-	-	-	-	-	-	-	-		- \$4,808,000
CONSTRUCTION	Local	-	-	\$1,202,000	-	-	-	-	-	-	-	-		- \$1,202,000
Total CONSTRUCTION		-	-	\$6,010,000	-	-	-	-	-	-	-	-	·	- \$6,010,000
Total Programmed		-	\$4,259,000	\$6,010,000	-	-	-	-	-	-	-	-		- \$10,269,000

CURRENT CHANGE REASON	Schedule / Funding / Scope- Update Data entry or typographical errors.
PROJECT CHANGES	Lead Agency changed from "Asheville" to "Buncombe County" Plan Revision Name changed from "October 2023 Amendments" to "February 2024 Amendment"
FUNDING CHANGES	N/A
FEDERAL PROJECT COST	Stays the same \$8,214,000
TOTAL PROJECT COST	Stays the same \$10,269,000



TOTAL LENGTH

0

EB-5774B - THE MILLS AT RIVERSIDE TO US 25. CONSTRUCT MULTI-USE PATH.

LEAD AGENCY Buncombe County PROJECT TYPE

BIKE/PED

COUNTY BUNCOMBE DIVISION(S) 13

CONSTRUCTION YEAR

LOCALLY ADMINISTERED PROJECT ROUTE/ROAD NAME

BEAVERDAM CREEK GREENWAY

TOTAL LENGTH

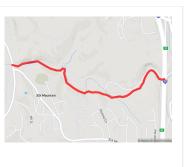
TOTAL COST \$4,058,000

2026

PROJECT DESRIPTION
THE MILLS AT RIVERSIDE TO US 25. CONSTRUCT MULTI-USE PATH.

PHASE	FUND SOURCE	PRIOR	FY2024	FY2025	FY2026	FY2027	FY2028	FY2029	FY2030	FY2031	FY2032	FY2033	FUTURE	TOTAL
RIGHT-OF-WAY	Transportation Alternatives Program (Direct Attributable)	-	-	\$310,000	-	-	-	-	-	-	-	-	-	- \$310,000
RIGHT-OF-WAY	Surface Transportation Block Grant Program (Direct Attributable)	-	-	\$176,000	-	-	-	-	-	-	-	-	-	\$176,000
RIGHT-OF-WAY	Local	-	-	\$122,000	-	-	-	-	-	-	-	-	-	\$122,000
Total RIGHT-OF- WAY		-	-	\$608,000	-	-	-	-	-	-	-	-	-	\$608,000
CONSTRUCTION	Local	-	-	-	\$690,000	-	-	-	-	-	-	-	-	\$690,000
CONSTRUCTION	Surface Transportation Block Grant Program (Direct Attributable)	-	-	-	\$760,000	-	-	-	-	-	-	-	-	\$760,000
CONSTRUCTION	Surface Transportation Block Grant Program (Any Area)	-	-	-	\$2,000,000	-	-	-	-	-	-	-	-	\$2,000,000
Total CONSTRUCTION		-	-	-	\$3,450,000	-	-	-	-	-	-	-	-	\$3,450,000
Total Programmed		-	-	\$608,000	\$3,450,000	-	-	-	-	-	-	-		\$4,058,000

CURRENT CHANGE REASON	Schedule / Funding / Scope- Update Data entry or typographical errors.
PROJECT CHANGES	Lead Agency changed from "Asheville" to "Buncombe County" Plan Revision Name changed from "24-33 Adoption" to "February 2024 Amendment"
FUNDING CHANGES	N/A
FEDERAL PROJECT COST	Stays the same \$3,246,000
TOTAL PROJECT COST	Stays the same \$4,058,000



EB-5822 - CONSTRUCT MULTI-USE PATH ALONG RIVERSIDE DRIVE FROM HILL STREET TO US PEARSON BRIDGE RD

LEAD AGENCY PROJECT TYPE COUNTY DIVISION(S)

Asheville BIKE/PED BUNCOMBE 13

TOTAL LENGTH CONSTRUCTION YEAR LOCALLY ADMINISTERED PROJECT ROUTE/ROAD NAME NORTH RAD GREENWAY

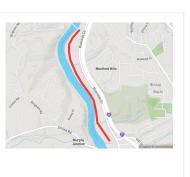
2026

TOTAL COST PROJECT DESRIPTION

\$4,600,000 CONSTRUCT MULTI-USE PATH ALONG RIVERSIDE DRIVE FROM HILL STREET TO PEARSON BRIDGE RD

PHASE	FUND SOURCE	PRIOR	FY2024	FY2025	FY2026	FY2027	FY2028	FY2029	FY2030	FY2031	FY2032	FY2033	FUTURE	TOTAL
RIGHT-OF-WAY	Local	-	-	\$120,000	-	-	-	-	-	-	-	-		\$120,000
RIGHT-OF-WAY	Transportation Alternatives Program (Any Area)	-	-	\$480,000	-	-	-	-	-	-	-	-		\$480,000
Total RIGHT-OF- WAY		-	-	\$600,000	-	-	-	-	-	-	-	-	-	\$600,000
CONSTRUCTION	Transportation Alternatives Program (Any Area)	-	-	-	\$3,200,000	-	-	-	-	-	-	-	-	\$3,200,000
CONSTRUCTION	Local	-	-	-	\$800,000	-	-	-	-	-	-	-	-	\$800,000
Total CONSTRUCTION		-	-	-	\$4,000,000	-	-	-	-	-	-	-		\$4,000,000
Total Programmed		-	-	\$600,000	\$4,000,000	-	-	-	-	-	-	-		\$4,600,000

Schedule / Funding / Scope- Update Change in the project design or scope that significantly changes the termini or project type, purpose, o number of through lanes on a non-exempt (for transportation conformi purposes) project
Title changed from "CONSTRUCT MULTI-USE PATH ALONG RIVERSIDE DRIVE FROM HILL STREET TO US 19/23/70 AT BROADWAY" to "CONSTRUCT MULTI-USE PATH ALONG RIVERSID DRIVE FROM HILL STREET TO US PEARSON BRIDGE RD"
Description changed from "CONSTRUCT MULTI-USE PATH ALONG RIVERSIDE DRIVE FROM HILL STREET TO US 19/23/70 AT BROADWAY" to "CONSTRUCT MULTI-USE PATH ALONG RIVERSID DRIVE FROM HILL STREET TO PEARSON BRIDGE RD"
Plan Revision Name changed from "October 2023 Amendments" to "February 2024 Amendment"
Transportation Alternatives Program (Any Area)
+ Increase funds in FY 2025 in ROW from \$103,000 to \$480,000 Local
+ Increase funds in FY 2025 in ROW from \$26,000 to \$120,000
Increased from \$3,303,000 to \$3,680,000 (11.41%)



HS-2013O - SR 3075 (ONTEORA BOULEVARD), BRIDGE #1004600VER I-40. CONSTRUCT SIDEWALK AND UPGRADEBRIDGE RAIL.

LEAD AGENCY PROJECT TYPE COUNTY DIVISION(S) NCDOT HIGHWAY CONSTRUCTION YEAR LOCALLY ADMINISTERED PROJECT ROUTE/ROAD NAME TOTAL LENGTH 2025

TOTAL COST PROJECT DESRIPTION

SR 3075 (ONTEORA BOULEVARD), BRIDGE #100460 OVER I-40. CONSTRUCT SIDEWALK AND UPGRADE BRIDGE RAIL. \$395,000

PHASE	FUND SOURCE	PRIOR	FY2024	FY2025	FY2026	FY2027	FY2028	FY2029	FY2030	FY2031	FY2032	FY2033	FUTURE	TOTAL
CONSTRUCTION	HIGHWAY SAFETY IMPROVEMENT PROGRAM	-	-	\$395,000	-	-	-	-	-	-	-	-	_	\$395,000
Total CONSTRUCTION		-	-	\$395,000	-	-	-	-	-	-	-	-	-	\$395,000
Total Programmed		-	-	\$395,000	-	-	-	-	-	-	-	-	-	\$395,000

CURRENT CHANGE REASON	Schedule / Funding / Scope- Update Project schedule shifts that move ROW, major capital acquisitions, or construction authorization dates either in or out of the 4 year TIP time window
PROJECT CHANGES	Plan Revision Name changed from "October 2023 Amendments" to "February 2024 Amendment" CONSTRUCTION YEAR changed from "None" to "2025"
FUNDING CHANGES	HIGHWAY SAFETY IMPROVEMENT PROGRAM - Decrease funds in FY 2024 in CON from \$395,000 to \$0 + Increase funds in FY 2025 in CON from \$0 to \$395,000
FEDERAL PROJECT COST	Stays the same \$395,000
TOTAL PROJECT COST	Stays the same \$395,000



I-2513B - SR 3548 (HAYWOOD ROAD) TO US 19/23 AT SR 1781 (BROADWAY STREET)

LEAD AGENCY PROJECT TYPE HIGHWAY

COUNTY

DIVISION(S)

NCDOT

BUNCOMBE

CONSTRUCTION YEAR

LOCALLY ADMINISTERED PROJECT ROUTE/ROAD NAME

I-40, I-26

TOTAL LENGTH

TOTAL COST \$1,082,316,000 PROJECT DESRIPTION

SR 3548 (HAYWOOD ROAD) TO US 19/23 AT SR 1781 (BROADWAY STREET)

PHASE	FUND SOURCE	PRIOR	FY2024	FY2025	FY2026	FY2027	FY2028	FY2029	FY2030	FY2031	FY2032	FY2033	FUTURE	TOTAL
RIGHT-OF-WAY	National Highway Performance Program	-	\$15,070,000	-	\$45,490,000	\$15,070,000	\$15,070,000	-	-	-	-	-	-	\$90,700,000
Total RIGHT-OF- WAY		-	\$15,070,000	-	\$45,490,000	\$15,070,000	\$15,070,000	-	-	-	-	-	-	\$90,700,000
GARVEE ROW	National Highway Performance Program	-	-	\$5,148,000	\$5,148,000	\$5,148,000	\$5,148,000	\$5,148,000	\$5,148,000	\$5,148,000	\$5,148,000	\$5,148,000	\$30,888,000	\$77,220,000
Total GARVEE ROW		-	-	\$5,148,000	\$5,148,000	\$5,148,000	\$5,148,000	\$5,148,000	\$5,148,000	\$5,148,000	\$5,148,000	\$5,148,000	\$30,888,000	\$77,220,000
CONSTRUCTION	National Highway Performance Program	-	\$32,168,000	-	\$13,008,000	\$64,966,000	\$193,008,000	\$104,546,000	\$88,462,000	\$8,042,000	-	-	-	\$504,200,000
Total CONSTRUCTION		-	\$32,168,000	-	\$13,008,000	\$64,966,000	\$193,008,000	\$104,546,000	\$88,462,000	\$8,042,000	-	-	-	\$504,200,000
GARVEE CON	National Highway Performance Program	-	-	\$15,440,000	\$15,444,000	\$25,740,000	\$25,740,000	\$25,740,000	\$25,740,000	\$25,740,000	\$25,740,000	\$25,740,000	\$175,032,000	\$386,096,000
Total GARVEE CON		-	-	\$15,440,000	\$15,444,000	\$25,740,000	\$25,740,000	\$25,740,000	\$25,740,000	\$25,740,000	\$25,740,000	\$25,740,000	\$175,032,000	\$386,096,000
UTILITIES	National Highway Performance Program	-	\$1,205,000	\$10,845,000	\$10,845,000	\$1,205,000	-	-	-	-	-	-	-	\$24,100,000
Total UTILITIES		-	\$1,205,000	\$10,845,000	\$10,845,000	\$1,205,000	-	-	-	-	-	-	-	\$24,100,000
Total Future Costs		-	-	-	-	-	-	-	-	-	-	-	\$205,920,000	\$205,920,000
Total Programmed		-	\$48,443,000	\$31,433,000	\$89,935,000	\$112,129,000	\$238,966,000	\$135,434,000	\$119,350,000	\$38,930,000	\$30,888,000	\$30,888,000	\$205,920,000	\$1,082,316,000

CURRENT CHANGE REASON	Schedule / Funding / Scope- Update increases in highway projects that exceed both \$2 million and 25% of the original cost and may affect fiscal constraint
PROJECT CHANGES	Plan Revision Name changed from "24-33 Adoption" to "February 2024 Amendment"
	- Decrease funds in FY 2027 in G-CON from \$6,435,000 to \$0 + Increase funds in FY 2027 in UT from \$0 to \$1,205,000 - Decrease funds in FY 2028 in G-ROW from \$6,435,000 to \$5,148,000
	+ Increase funds in FY 2028 in CON from \$41,860,000 to \$193,008,000



	+ Increase funds in FY 2028 in G-CON from \$12,870,000 to \$25,740,000	
	+ Increase funds in FY 2028 in ROW from \$0 to \$15,070,000	
	- Decrease funds in FY 2028 in G-CON from \$6,435,000 to \$0	
	- Decrease funds in FY 2029 in G-ROW from \$6,435,000 to \$5,148,000	
	+ Increase funds in FY 2029 in G-CON from \$12,870,000 to \$25,740,000	
	+ Increase funds in FY 2029 in CON from \$0 to \$104,546,000	
	- Decrease funds in FY 2029 in G-CON from \$6,435,000 to \$0	
	- Decrease funds in FY 2030 in G-ROW from \$6,435,000 to \$5,148,000	
	+ Increase funds in FY 2030 in G-CON from \$12,870,000 to \$25,740,000	
	+ Increase funds in FY 2030 in CON from \$0 to \$88,462,000	
	- Decrease funds in FY 2030 in G-CON from \$6,435,000 to \$0	
	- Decrease funds in FY 2031 in G-ROW from \$6,435,000 to \$5,148,000	
	+ Increase funds in FY 2031 in G-CON from \$12,870,000 to \$25,740,000	
	+ Increase funds in FY 2031 in CON from \$0 to \$8,042,000	
	- Decrease funds in FY 2031 in G-CON from \$6,435,000 to \$0	
	- Decrease funds in FY 2032 in G-ROW from \$6,435,000 to \$5,148,000	
	+ Increase funds in FY 2032 in G-CON from \$12,870,000 to \$25,740,000	
	- Decrease funds in FY 2033 in G-ROW from \$6,435,000 to \$5,148,000	
	+ Increase funds in FY 2033 in G-CON from \$12,870,000 to \$25,740,000	
	- Decrease funds in FY 2040 in G-ROW from \$38,610,000 to \$30,888,000	
	+ Increase funds in FY 2040 in G-CON from \$102,960,000 to \$175,032,000	
FEDERAL PROJECT COST	Increased from \$784,300,000 to \$1,082,316,000 (38.00%)	
TOTAL PROJECT COST	Increased from \$884,300,000 to \$1,082,316,000 (22.39%)	

I-2513D - SR 1517 (HILL STREET) TO SR 1781 (BROADWAY STREET)

LEAD AGENCY PROJECT TYPE NCDOT HIGHWAY

COUNTY

DIVISION(S)

BUNCOMBE

TOTAL LENGTH

CONSTRUCTION YEAR

LOCALLY ADMINISTERED PROJECT ROUTE/ROAD NAME

SR 1477 (RIVERSIDE DRIVE)

TOTAL COST \$49,722,000 PROJECT DESRIPTION

SR 1517 (HILL STREET) TO SR 1781 (BROADWAY STREET)

PHASE	FUND SOURCE	PRIOR	FY2024	FY2025	FY2026	FY2027	FY2028	FY2029	FY2030	FY2031	FY2032	FY2033	FUTURE	TOTAL
RIGHT-OF-WAY	Surface Transportation Block Grant Program (Any Area)	-	\$9,960,000	\$9,960,000	\$2,490,000	\$2,409,000	-	-	-	-	-	-	-	\$24,819,000
Total RIGHT-OF- WAY		-	\$9,960,000	\$9,960,000	\$2,490,000	\$2,409,000	-	-	-	-	-	-	-	\$24,819,000
CONSTRUCTION	Surface Transportation Block Grant Program (Any Area)	-	\$864,000	\$1,080,000	\$4,104,000	\$4,968,000	\$5,184,000	\$2,808,000	\$2,379,000	\$216,000	-	-	-	\$21,603,000
Total CONSTRUCTION		-	\$864,000	\$1,080,000	\$4,104,000	\$4,968,000	\$5,184,000	\$2,808,000	\$2,379,000	\$216,000	-	-	-	\$21,603,000
UTILITIES	Surface Transportation Block Grant Program (Any Area)	-	\$165,000	\$1,485,000	\$1,485,000	\$165,000	-	-	-	-	-	-	-	\$3,300,000
Total UTILITIES		-	\$165,000	\$1,485,000	\$1,485,000	\$165,000	-	-	-	-	-	-	-	\$3,300,000
Total Programmed		-	\$10,989,000	\$12,525,000	\$8,079,000	\$7,542,000	\$5,184,000	\$2,808,000	\$2,379,000	\$216,000	-	-	-	\$49,722,000

CURRENT CHANGE REASON	Schedule / Funding / Scope- Update increases in highway projects that exceed both \$2 million and 25% of the original cost and may affect fiscal constraint
PROJECT CHANGES	Plan Revision Name changed from "24-33 Adoption" to "February 2024 Amendment"
	Surface Transportation Block Grant Program (Any Area)
	+ Increase funds in FY 2024 in ROW from \$6,120,000 to \$9,960,000
	- Decrease funds in FY 2024 in CON from \$7,863,000 to \$864,000
	- Decrease funds in FY 2024 in UT from \$1,550,000 to \$165,000
	+ Increase funds in FY 2025 in ROW from \$6,120,000 to \$9,960,000
	- Decrease funds in FY 2025 in CON from \$5,237,000 to \$1,080,000
	- Decrease funds in FY 2025 in UT from \$1,550,000 to \$1,485,000
	- Decrease funds in FY 2026 in ROW from \$3,060,000 to \$2,490,00
FUNDING CHANGES	+ Increase funds in FY 2026 in CON from \$0 to \$4,104,000
SHAROLO	+ Increase funds in FY 2026 in UT from \$0 to \$1,485,000
	+ Increase funds in FY 2027 in ROW from \$0 to \$2,409,000
	+ Increase funds in FY 2027 in CON from \$0 to \$4,968,000
	+ Increase funds in FY 2027 in UT from \$0 to \$165,000
	+ Increase funds in FY 2028 in CON from \$0 to \$5,184,000
	+ Increase funds in FY 2029 in CON from \$0 to \$2,808,000
	+ Increase funds in FY 2030 in CON from \$0 to \$2,379,000
	+ Increase funds in FY 2031 in CON from \$0 to \$216,000
FEDERAL PROJECT COST	Increased from \$31,500,000 to \$49,722,000 (57.85%)
TOTAL PROJECT COST	Increased from \$31,500,000 to \$49,722,000 (57.85%)



EAD AGENCY CDOT		PROJE HIGH\	CT TYPE VAY			COUNT			DI 13	VISION(S)				
ONSTRUCTION YEA	.R	LOCAL	LY ADMIN	NISTERED	PROJEC	T ROUTE	ROAD NAME		TC 0	TAL LENG	тн			
OTAL COST 4,110,000			CT DESR		IILE MAF	RKER 44. REI	HABILITATE BF	RIDGES.						
PHASE	FUND SOURCE	PRIOR	FY2024	FY2025	FY2026	6 FY202	7 FY2028	FY2029	FY2030	FY2031	FY2032	FY2033	FUTURE	тотя
CONSTRUCTION	National Highway Performance Program (Interstate Maintenance)	-	-	-		- \$2,495,000) \$1,615,000	-	-	-	-	-	-	\$4,110,00
Total CONSTRUCTION		-	-	-	-	- \$2,495,00	\$1,615,000	-	-	-	-	-	-	\$4,110,00
Total Programmed		-	-			- \$2,495,00	\$1,615,000	-	-	-	-	-		\$4,110,00
CURRENT CHAN			-			-	le shifts in year		gh 4 that r	nove proj	ect compl	etion date	S	
PROJECT CHAN	GES			-		1-33 Adoption n "2025" to "2	to "February 2	2024 Amer	ndment"					
	Na	ational H	ghway F	Performa	nce Prog	gram (Interst	ate Maintenan	ce)						
	- 0	Decrease	funds in	FY 2025	in CON f	rom \$2,623,0	00 to \$0							
FUNDING CHANG	GES +	Increase	funds in l	FY 2027 i	in CON fr	om \$0 to \$2,4	95,000							
	- [Decrease	funds in	FY 2026	in CON f	rom \$1,487,0	00 to \$0							
	+	Increase	funds in l	FY 2028 i	in CON fr	om \$0 to \$1,6	15,000							
FEDERAL PROJE	ECT St	ays the s	ame \$4,1	10,000										
TOTAL PROJECT		ays the s												

I-5901 - MI	II EMADKE	ED 4 TO	MII EI	MADK	ED 0 E		IT DEUAD	II ITATION	J					
LEAD AGENCY	ILLIVIAINN	PROJEC HIGHW	T TYPE	VIAIXIX	LIX 9. F	COUNTY		ILITATIO	DIVISIO	DN(S)				
CONSTRUCTION YEAR	ιR	LOCALL	Y ADMIN	ISTERED	PROJECT	ROUTE/F	ROAD NAME		TOTAL	LENGTH				
OTAL COST 20,907,000		PROJEC MILEM			EMARKE	R 9. PAVEME	NT REHABIL	TATION.						
PHASE	FUND SOURCE	PRIOR	FY2024	FY2025	FY2026	FY2027	FY2028	FY2029	FY2030	FY2031	FY2032	FY2033	FUTURE	тота
CONSTRUCTION	National Highway Performance Program (Interstate Maintenance	-		-	-	\$6,811,000	\$9,894,000	\$4,202,000	-	-	-	-	-	\$20,907,00
Total CONSTRUCTION		-	-	-	-	\$6,811,000	\$9,894,000	\$4,202,000	-	-	-	-	-	\$20,907,00
Total Programmed		-	-	-	-	\$6,811,000	\$9,894,000	\$4,202,000	-	-	-	-	-	\$20,907,00
CURRENT CHAN REASON			-			•	e shifts in year	rs 1 through 4 ation Plan	that move	project o	completion	n dates		
PROJECT CHANG	GES			-		33 Adoption" "2025" to "20	•	024 Amendme	ent"					
FUNDING CHANG	GES	- Decrease fu + Increase fu - Decrease fu + Increase fu - Decrease fu	unds in I Inds in F unds in I Inds in F unds in I	FY 2025 FY 2027 FY 2026 FY 2028 FY 2027	in CON from	ram (Interstation \$7,252,000 mm \$0 to \$6,81 mm \$9,708,000 mm \$0 to \$9,880 mm \$3,946,000 mm \$0 to \$4,200 mm \$0	11,000 0 to \$0 94,000 0 to \$0	ce)						
FEDERAL PROJE	ECT	Increased fro	om \$20,9	906,000	o \$20,907	7,000 (0.00%)								
TOTAL PROJECT	Г	Increased fro	m \$20,9	906,000	o \$20,907	,000 (0.00%)								

I-5925 - MIL	LE MARKE	ER 50 T	O POI	K CO	UNTY	LINE. PAV	'EMENT F	REHABILI	TATION	١.				
LEAD AGENCY NCDOT		PROJE HIGHV	CT TYPE VAY			COUNTY HENDER	RSON		DIVISIO	ON(S)				
CONSTRUCTION YEAR	₹	LOCAL	LY ADMIN	ISTERED	PROJECT	ROUTE/R I-26	OAD NAME		TOTAL	LENGTH				
TOTAL COST 615,200,000			CT DESR MARKER		OLK COU	NTY LINE. PA	VEMENT REI	HABILITATION	١.					
PHASE	FUND SOURCE	PRIOR	FY2024	FY2025	FY2026	FY2027	FY2028	FY2029	FY2030	FY2031	FY2032	FY2033	FUTURE	TOTAL
CONSTRUCTION	National Highway Performance Program (Interstate Maintenance)	-	-	-	-	\$4,905,000	\$8,151,000	\$2,144,000	-	-	-	-	-	\$15,200,000
Total \$4,905,000 \$8,151,000 \$2,144,000								-	\$15,200,000					
Total \$4,905,000 \$8,151,000 \$2,144,000								-	\$15,200,000					
CURRENT CHANGE REASON Schedule / Funding / Scope- Update Project schedule shifts in years 1 through 4 that move project completion dates across Horizon Years as determined by the Long Range Transportation Plan Plan Revision Name changed from "24-33 Adoption" to "February 2024 Amendment"														
PROJECT CHANG		ONSTRUC	CTION Y	EAR chan	iged from	"2025" to "202	27"							
					-	ram (Interstat om \$5,057,000	e Maintenand to \$0	e)						
	+	Increase f	unds in F	Y 2027 ir	n CON fro	m \$0 to \$4,90	5,000							
FUNDING CHANG	ES -	Decrease	funds in I	Y 2026 i	n CON fro	om \$8,105,000) to \$0							
	+	Increase f	unds in F	Y 2028 ir	n CON fro	m \$0 to \$8,15	1,000							
	-	Decrease	funds in I	Y 2027 i	n CON fro	om \$2,037,000) to \$0							
	+	Increase f	unds in F	Y 2029 ir	n CON fro	m \$0 to \$2,14	4,000							
FEDERAL PROJE	CT Ir	Increased from \$15,199,000 to \$15,200,000 (0.01%)												
TOTAL PROJECT COST	Ir	Increased from \$15,199,000 to \$15,200,000 (0.01%)												

I-5928 - MI	LE MARKE	R 34 T	O BUI	1COM	BE CO	UNTY	LINE. I	PAVEN	IENT REH	ABILITAT	ION.			
LEAD AGENCY PROJECT TYPE NCDOT HIGHWAY						COUNTY HAYWOOD				DIVISION(S)				
DNSTRUCTION YEAR LOCALLY ADMINISTERED PROJECT ROUTE/ROAD NAME TOTAL LENGTH 030 - I-40 0														
TOTAL COST PROJECT DESRIPTION \$8,750,000 MILE MARKER 34 TO BUNCOMBE COUNTY LINE. PAVEMENT REHABILITATION.														
PHASE	FUND SOURCE	PRIOR	FY2024	FY2025	FY2026	FY2027	FY2028	FY2029	FY2030	FY2031	FY2032	FY2033	FUTURE	тот
CONSTRUCTION	National Highway Performance Program (Interstate Maintenance)	-		-	-	-	-	-	\$3,376,000	\$4,914,000	\$460,000	-		\$8,750,0
Total CONSTRUCTION		-	-	-	-	-	-	-	\$3,376,000	\$4,914,000	\$460,000	-	-	\$8,750,0
Total Programmed		-	-		-	-	-	-	\$3,376,000	\$4,914,000	\$460,000	-	-	\$8,750,0

CURRENT CHANGE REASON	Schedule / Funding / Scope- Update Any change to projects in years 5 or later
PROJECT CHANGES	Plan Revision Name changed from "24-33 Adoption" to "February 2024 Amendment" CONSTRUCTION YEAR changed from "2028" to "2030"
FUNDING CHANGES	National Highway Freight Program - Decrease funds in FY 2028 in CON from \$3,345,000 to \$0 - Decrease funds in FY 2029 in CON from \$4,672,000 to \$0 - Decrease funds in FY 2030 in CON from \$423,000 to \$0 National Highway Performance Program (Interstate Maintenance) - Decrease funds in FY 2028 in CON from \$123,000 to \$0 + Increase funds in FY 2030 in CON from \$0 to \$3,376,000 - Decrease funds in FY 2029 in CON from \$172,000 to \$0 + Increase funds in FY 2031 in CON from \$0 to \$4,914,000 - Decrease funds in FY 2030 in CON from \$16,000 to \$0 + Increase funds in FY 2030 in CON from \$16,000 to \$0
FEDERAL PROJECT COST	Decreased from \$8,751,000 to \$8,750,000 (-0.01%)
TOTAL PROJECT COST	Decreased from \$8,751,000 to \$8,750,000 (-0.01%)

U-5019A - CONSTRUCT TOWN BRANCH GREENWAY.

LEAD AGENCY PROJECT TYPE NCDOT HIGHWAY

BUNCOMBE

LOCALLY ADMINISTERED PROJECT

2025

CONSTRUCTION YEAR

ROUTE/ROAD NAME RIVERWAY MULTI-MODAL NETWORK

TOTAL LENGTH

DIVISION(S)

TOTAL COST \$4,267,000

PROJECT DESRIPTION
CONSTRUCT TOWN BRANCH GREENWAY.

PHASE	FUND SOURCE	PRIOR	FY2024	FY2025	FY2026	FY2027	FY2028	FY2029	FY2030	FY2031	FY2032	FY2033	FUTURE	TOTAL
CONSTRUCTION	Local	-	-	\$855,000	-	-	-	-	-	-	-	-	-	\$855,000
CONSTRUCTION	Surface Transportation Block Grant Program (Any Area)	-	-	\$1,706,000	\$1,706,000	-	-	-	-	-	-	-	-	\$3,412,000
Total CONSTRUCTION		-	-	\$2,561,000	\$1,706,000	-	-	-	-	-	-	-	-	\$4,267,000
Total Programmed		-	-	\$2,561,000	\$1,706,000	-	-	-	-	-	-	-	-	\$4,267,000

CURRENT CHANGE REASON	Schedule / Funding / Scope- Update Project schedule shifts in years 1 through 4 that move project completion dates across Horizon Years as determined by the Long Range Transportation Plan
PROJECT CHANGES	Plan Revision Name changed from "October 2023 Amendments" to "February 2024 Amendment" CONSTRUCTION YEAR changed from "2024" to "2025"
FUNDING CHANGES	Surface Transportation Block Grant Program (Any Area) - Decrease funds in FY 2024 in CON from \$1,706,000 to \$0 + Increase funds in FY 2025 in CON from \$0 to \$1,706,000 - Decrease funds in FY 2026 in CON from \$0 to \$1,706,000 to \$0 + Increase funds in FY 2026 in CON from \$0 to \$1,706,000 Local - Decrease funds in FY 2024 in CON from \$855,000 to \$0 + Increase funds in FY 2025 in CON from \$0 to \$855,000
FEDERAL PROJECT COST	Stays the same \$3,412,000
TOTAL PROJECT COST	Stays the same \$4,267,000



U-5019D - LIVINGSTON STREET COMPLETE STREETS IMPROVEMENTS.

LEAD AGENCY PROJECT TYPE COUNTY

NCDOT

HIGHWAY

BUNCOMBE

DIVISION(S) 13

CONSTRUCTION YEAR 2026

LOCALLY ADMINISTERED PROJECT

ROUTE/ROAD NAME RIVERWAY MULTI-MODAL NETWORK TOTAL LENGTH

TOTAL COST \$1,500,000

PROJECT DESRIPTION LIVINGSTON STREET COMPLETE STREETS IMPROVEMENTS.

PHASE	FUND SOURCE	PRIOR	FY2024	FY2025	FY2026	FY2027	FY2028	FY2029	FY2030	FY2031	FY2032	FY2033	FUTURE	TOTAL
CONSTRUCTION	Local	-	-	-	\$1,500,000	-	-	-	-	-	-	-	-	\$1,500,000
Total CONSTRUCTION		-	-	-	\$1,500,000	-	-	-	-	-	-	-	-	\$1,500,000
Total Programmed		-	-	-	\$1,500,000	-	-	-	-	-	-	-	-	\$1,500,000

CURRENT CHANGE REASON	Schedule / Funding / Scope- Update Project schedule shifts in years 1 through 4 that move project completion dates across Horizon Years as determined by the Long Range Transportation Plan
PROJECT CHANGES	Plan Revision Name changed from "October 2023 Amendments" to "February 2024 Amendment" CONSTRUCTION YEAR changed from "2023" to "2026"
FUNDING CHANGES	Local - Decrease funds in FY 2025 in CON from \$1,500,000 to \$0 + Increase funds in FY 2026 in CON from \$0 to \$1,500,000
FEDERAL PROJECT COST	Stays the same \$0
TOTAL PROJECT COST	Stays the same \$1,500,000



U-5019E - CRAVEN STREET BRIDGE IMPROVEMENTS OVER THE FRENCH BROAD RIVER

LEAD AGENCY PROJECT TYPE COUNTY

NCDOT HIGHWAY BUNCOMBE

CONSTRUCTION YEAR LOCALLY ADMINISTERED PROJECT ROUTE/ROAD NAME

RIVERWAY MULTI-MODAL NETWORK 2027

TOTAL COST PROJECT DESRIPTION

\$5,250,000 CRAVEN STREET BRIDGE IMPROVEMENTS OVER THE FRENCH BROAD RIVER

PHASE	FUND SOURCE	PRIOR	FY2024	FY2025	FY2026	FY2027	FY2028	FY2029	FY2030	FY2031	FY2032	FY2033	FUTURE	TOTAL
CONSTRUCT	Surface Transportation FION Block Grant Program (Any Area)	-	-	-	-	\$4,200,000	-	-	-	-	-	-	-	\$4,200,000
CONSTRUCT	ION Local	-	-	-	-	\$1,050,000	-	-	-	-	-	-	-	\$1,050,000
Total CONSTRUCT	TION	-	-	-	-	\$5,250,000	-	-	-	-	-	-	-	\$5,250,000
Total Programmed		-	-	-		\$5,250,000	-		-	-	-	-	-	\$5,250,000

CURRENT CHANGE REASON	Schedule / Funding / Scope- Update Project schedule shifts in years 1 through 4 that move project completion dates across Horizon Years as determined by the Long Range Transportation Plan
PROJECT CHANGES	Plan Revision Name changed from "November 2023 Amendments" to "February 2024 Amendment" CONSTRUCTION YEAR changed from "2025" to "2027"
FUNDING CHANGES	Surface Transportation Block Grant Program (Any Area) - Decrease funds in FY 2025 in CON from \$4,200,000 to \$0 + Increase funds in FY 2027 in CON from \$0 to \$4,200,000 Local - Decrease funds in FY 2025 in CON from \$1,050,000 to \$0 + Increase funds in FY 2027 in CON from \$0 to \$1,050,000
FEDERAL PROJECT COST	Stays the same \$4,200,000
TOTAL PROJECT COST	Stays the same \$5,250,000



DIVISION(S)

TOTAL LENGTH

U-5886 - SR 1171 (WILLOW ROAD) TO US 176 (SPARTANBURG HIGHWAY). REALIGN AND EXTEND ROADWAY.

LEAD AGENCY PROJECT TYPE COUNTY DIVISION(S)

NCDOT HIGHWAY HENDERSON 14

CONSTRUCTION YEAR LOCALLY ADMINISTERED PROJECT ROUTE/ROAD NAME TOTAL LENGTH

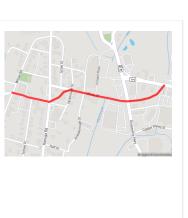
2026 - SR 1170 (WHITE STREET)

TOTAL COST PROJECT DESRIPTION

\$33,652,000 SR 1171 (WILLOW ROAD) TO US 176 (SPARTANBURG HIGHWAY). REALIGN AND EXTEND ROADWAY.

RIGHT-OF-WAY Trust Funds - \$5,791,000 \$5,791,000 \$1,930,000 \$3,740,000 \$17,252,000 Funds - \$5,791,000 \$5,791,000 \$1,930,000 \$3,740,000 \$17,252,000 Funds - \$5,791,000 \$5,791,000 \$1,930,000 \$3,740,000 \$17,252,000 Funds \$17,252,000 Funds \$17,252,000 Funds \$17,252,000 Funds \$17,252,000 Funds \$17,252,000 Funds															
RIGHT-OF-WAY Trust Funds - \$5,791,000 \$5,791,000 \$1,930,000 \$3,740,000 \$17,252,000 Total RIGHT-OF-WAY Trust - \$5,791,000 \$5,791,000 \$1,930,000 \$3,740,000 \$17,252,000 CONSTRUCTION Highway Trust \$3,104,000 \$6,683,000 \$4,356,000 \$957,000 \$15,100,000 Total CONSTRUCTION \$3,104,000 \$6,683,000 \$4,356,000 \$957,000 \$15,100,000 UTILITIES Trust Funds - \$1,300,000 \$1,300,000 Total UTILITIES - \$1,300,000 \$1,300,000 Total - \$7,091,000 \$5,791,000 \$5,034,000 \$10,423,000 \$4,356,000 \$957,000 \$13,300,000	PHASE		PRIOR	FY2024	FY2025	FY2026	FY2027	FY2028	FY2029	FY2030	FY2031	FY2032	FY2033	FUTURE	TOTAL
WAY - \$5,791,000 \$5,791,000 \$1,930,000 \$3,740,000 \$17,252,000 CONSTRUCTION Trust Funds \$3,104,000 \$6,683,000 \$4,356,000 \$957,000 \$15,100,000 Total CONSTRUCTION \$3,104,000 \$6,683,000 \$4,356,000 \$957,000 \$15,100,000 UTILITIES Trust Funds - \$1,300,000 \$1,300,000 Total UTILITIES - \$1,300,000 \$1,300,000 Total - \$7,091,000 \$5,791,000 \$5,034,000 \$10,423,000 \$4,356,000 \$957,000 \$33,652,000	RIGHT-OF-WAY	Trust	-	\$5,791,000	\$5,791,000	\$1,930,000	\$3,740,000	-	-	-	-	-	-	-	\$17,252,000
CONSTRUCTION Trust Funds \$3,104,000 \$6,683,000 \$4,356,000 \$957,000 \$15,100,000 Funds Total CONSTRUCTION \$3,104,000 \$6,683,000 \$4,356,000 \$957,000 \$15,100,000 Funds Total UTILITIES Trust Funds - \$1,300,000 \$1,300,000 Funds Total UTILITIES - \$7,091,000 \$5,791,000 \$5,034,000 \$10,423,000 \$4,356,000 \$957,000 \$33,652,000 Funds			-	\$5,791,000	\$5,791,000	\$1,930,000	\$3,740,000	-	-	-	-	-	-	-	\$17,252,000
CONSTRUCTION \$3,104,000 \$6,683,000 \$4,356,000 \$957,000 \$15,100,000 UTILITIES Trust Funds - \$1,300,000	CONSTRUCTION	Trust	-	-	-	\$3,104,000	\$6,683,000	\$4,356,000	\$957,000	-	-	-	-	-	\$15,100,000
UTILITIES Trust Funds - \$1,300,000			-	-	-	\$3,104,000	\$6,683,000	\$4,356,000	\$957,000	-	-	-	-	-	\$15,100,000
Total - \$7.091.000 \$5.791.000 \$5.034.000 \$10.423.000 \$4.356.000 \$957.000 \$33.652.000	UTILITIES	Trust	-	\$1,300,000	-	-	-	-	-	-	-	-	-	-	\$1,300,000
- \$7.091.000 \$5.791.000 \$5.034.000 \$10.423.000 \$4.356.000 \$957.000 \$33.652.000	Total UTILITIES		-	\$1,300,000	-	-	-	-	-	-	-	-	-	-	\$1,300,000
			-	\$7,091,000	\$5,791,000	\$5,034,000	\$10,423,000	\$4,356,000	\$957,000	-	-	-	-	-	\$33,652,000

CURRENT CHANGE REASON	Schedule / Funding / Scope- Update Funding source changes betwee traditional funding sources (i.e. substituting available Congestion Mitigation Air Quality (CMAQ) funds for FTA section 5307 formula transit funds)
PROJECT CHANGES	Plan Revision Name changed from "November 2023 Amendments" to "February 2024 Amendment"
	Surface Transportation Block Grant Program (Any Area)
	- Decrease funds in FY 2026 in CON from \$3,104,000 to \$0
	- Decrease funds in FY 2027 in CON from \$6,683,000 to \$0
	- Decrease funds in FY 2028 in CON from \$4,356,000 to \$0
	- Decrease funds in FY 2029 in CON from \$957,000 to \$0
	Highway Trust Funds
	+ Increase funds in FY 2024 in ROW from \$0 to \$5,791,000
FUNDING CHANGES	+ Increase funds in FY 2024 in UT from \$0 to \$1,300,000
OHAII OLO	+ Increase funds in FY 2025 in ROW from \$0 to \$5,791,000
	+ Increase funds in FY 2026 in ROW from \$0 to \$1,930,000
	+ Increase funds in FY 2026 in CON from \$0 to \$3,104,000
	+ Increase funds in FY 2027 in CON from \$0 to \$6,683,000
	+ Increase funds in FY 2027 in ROW from \$0 to \$3,740,000
	+ Increase funds in FY 2028 in CON from \$0 to \$4,356,000
	+ Increase funds in FY 2029 in CON from \$0 to \$957,000
FEDERAL PROJECT COST	Decreased from \$15,100,000 to \$0 (-100%)
TOTAL PROJECT COST	Increased from \$15,100,000 to \$33,652,000 (122.86%)





Item 5A:

WNC Passenger Rail Update

The WNC Passenger Rail project has seen a couple of major milestones in the previous two months:

- -The Final WNC Passenger Rail Report was published by NCDOT, outlining the anticipated costs for restarting service, annual operating costs, estimated ridership, and estimated revenues. The report is available here: https://frenchbroadrivermpo.org/wp-content/uploads/2024/02/WNCReport Final 2023-12-06.pdf
- -The Asheville-to-Salisbury passenger rail extension was selected into the FRA Corridor ID program. This enters the project into a "pipeline" for passenger rail expansion projects and provides \$500,000 for additional environmental documentation and service planning.

Jason Meyers, the Rail Programs Manager with the NCDOT Rail Unit, will provide an update on the project as well as next steps.



Item 5B:

Division 13 Project Milestones for 2024

Hannah Smith, Division Planning Engineer with Division 13, will present on projects that are expected to be started, completed, or see significant progress over 2024 in Division 13. The 2024-2033 Transportation Improvement Program has more than \$2 billion in improvements slated for the MPO Planning Area over the next ten years and Hannah will present on the progress expected to be seen over the next year.



Item 6A:

Division Project Updates

Division 13: https://frenchbroadrivermpo.org/wp-content/uploads/2024/02/Div13 Feb Updates.pdf

Division 14: https://frenchbroadrivermpo.org/wp-content/uploads/2024/01/Div14 Feb Updates.pdf

Item 6B:

TPD Updates

Item 6C:

FHWA/FTA Updates

FHWA Bipartisan Infrastructure Law Website: https://www.fhwa.dot.gov/bipartisan-infrastructure-law/

FTA Bipartisan Infrastructure Law Website: https://www.transit.dot.gov/BIL

FHWA Updates - February 2024

President Approves Fiscal Year 2024 Appropriations Through March 1, 2024

On January 19, 2024, the President signed a <u>continuing resolution</u> to approve appropriations for Fiscal Year (FY) 2024 through March 1, 2024.

FHWA Issues Abeyance Memorandum for Greenhouse Gas Emissions Performance Measure

On January 26, 2024, the Federal Highway Administration (FHWA) issued an <u>abeyance memorandum</u> regarding the deadline for the initial targets and reports for the greenhouse gas emissions performance measure. FHWA has agreed that it will not seek to enforce the February 1, 2024, deadline for States to submit initial targets and reports, until March 29, 2024. More information is available <u>here</u> and <u>here</u>.

FHWA Publishes Notice of Proposed Rulemaking for National Performance Management Measures

On January 25, 2024, FHWA published a Notice of Proposed Rulemaking (NPRM) in the Federal Register [89 FR 4857] to request comments on proposed regulatory changes to the National Performance Management Measures. FHWA proposed substantive changes to three subparts of 23 CFR Part 490:

- Subpart A—General Information, which applies to all of the regulations throughout part 490;
- Subpart B—National Performance Management Measures for the Highway Safety Improvement Program; and
- Subpart E—National Performance Management Measures to Assess Performance of the National Highway System.

In addition, FHWA has also proposed non-substantive changes throughout the regulatory text to provide increased clarity. The comment deadline is February 26, 2024.

USDOT Announces \$4.9 Billion in Awards for the Mega and INFRA Grant Programs

On January 25, 2024, the U.S. Department of Transportation (USDOT) <u>announced</u> \$4.9 billion in awards from the National Infrastructure Project Assistance (Mega) grant program and the Infrastructure for Rebuilding America (INFRA) grant program. The Department awarded Mega grants to 11 projects that will generate national and regional economic, mobility, and safety benefits, and INFRA grants to 28 projects that will improve the safety, efficiency, and reliability of the movement of freight and people in and across rural and urban areas. More information is available here and here.

FHWA Announces \$623 Million in Awards for Charging and Fueling Infrastructure

On January 11, 2024, FHWA <u>announced</u> nearly \$623 million in awards from the Charging and Fueling Infrastructure Discretionary Grant Program to strategically deploy publicly accessible electric vehicle charging and alternative fueling infrastructure. The 47 awards are located across 22 States and Puerto Rico, and include 2 Tribes. More information is available here and here.

FHWA Announces \$150 Million in Awards for Electric Vehicle Charging Infrastructure

On January 18, 2024, FHWA <u>announced</u> nearly \$150 million in awards from the Electric Vehicle Charger Reliability and Accessibility Accelerator Program to make existing electric vehicle charging infrastructure more reliable. The 24 awards are located in 20 States, and were awarded to 14 State Departments of Transportation (DOTs) and 10 local entities. More information is available <u>here</u> and <u>here</u>.

USDOT Announces \$2.97 Million in Available Funding for Mobility Equity Research

On January 5, 2024, the USDOT published a Notice of Funding Opportunity (NOFO) to announce the availability of \$2.97 million in funding through the Mobility Equity Research Initiative. The USDOT seeks to advance research and technologies that support the Department's goal of expanding accessibility and mobility to underserved communities, including people with disabilities, older Americans, and rural and disadvantaged communities. The application deadline is March 5, 2024. More information is available here.

Application Deadlines Approaching for Other USDOT Discretionary Grant Opportunities

Please be aware of the approaching application deadlines for the following discretionary grant opportunities from the USDOT:

- February 2 Advanced Transportation Technology and Innovation (ATTAIN) Program;
- February 13 Innovative Coordinated Access and Mobility (ICAM) Pilot Program;
- February 28 Rebuilding American Infrastructure with Sustainability and Equity (RAISE) discretionary grant program;
- March 13 Rural Autonomous Vehicle (RAV) Program; and
- March 19 Bridge Investment Program, Planning and Bridge Project Grants.

USDOT Launches the Transforming Transportation Advisory Committee

On December 29, 2023, the USDOT <u>announced</u> the launch of the Transforming Transportation Advisory Committee (TTAC). TTAC is tasked with providing information, advice, and recommendations to the Secretary about needs, objectives, plans, and approaches for transportation innovation. More information is available here.

TRB Publishes Report on Critical Issues in Transportation for 2024 and Beyond

On January 2, 2024, the Transportation Research Board (TRB) announced the publication of a report on "<u>Critical Issues in Transportation for 2024 and Beyond</u>." The report focuses on five societal goals to meet the major challenges facing society: (1) Mitigating and responding to climate change, (2) Promoting equity and inclusion, (3) Increasing road safety, (4) Advancing public health, and (5) Building and sustaining a strong, competitive economy.

FHWA Resources on PEL, Safety, Active Transportation, VPI, and NEPA

FHWA recently published the following resources:

- Planning and Environmental Linkages (PEL) Handbook and Flowcharts;
- Proven Safety Countermeasures in Rural Communities;
- <u>Safe System Roadway Design Hierarchy: Engineering and Infrastructure-Related Countermeasures;</u>
- <u>TAP-ing into HSIP: Leveraging a Flexible Federal Share Provision for Certain Highway Safety Projects;</u>
- <u>Tribal Development of Trails and Other Dedicated Pedestrian and Bicycle Infrastructure</u>;
 and
- <u>Virtual Public Involvement (VPI) Practices in the National Environmental Policy Act</u> (NEPA) Case Studies.

Webinars on Air Mobility, Asset Management, Electric Vehicles, Freight, Prioritization, and Trails

Here is the registration information for some upcoming webinars:

- February 6 International Collaboration in Advanced Air Mobility;
- February 7 Global Benchmarking Study on Unmanned Aircraft Systems;
- February 7 Integrating Asset Management into the Transportation Planning and Programming Process;
- February 13 Permitting and Site Selection Strategies for Electric Vehicle Charging Infrastructure;
- February 13 Talking Freight: Leveraging Discretionary Grants for Freight Projects;
- February 14 Prioritization Process Pilot Program;
- February 15 The Advanced Air Mobility Workforce of the Future;
- February 15 Navigating Zoning and Building Codes for Electric Vehicle Charging;
- February 27 Curbside Electric Vehicle Charging Strategies; and
- February 28 Advancing Trails to Support Multimodal Networks and Resilient Infrastructure.



Item 6D:

NCDOT IMD Updates

Item 6E:

Committee & Workgroup Updates

Prioritization Subcommittee— met on February 7th; next meeting March 6th.

Transit Operators' Workgroup— last met on September 18th; next meeting TBD Points of Business/Discussion:

- September 18th Agenda:
 - o 5307 funding updates
 - NCDOT Regional Transit Study Update
 - Updates from Agencies

5307 Subrecipient Workgroup- met on January 23rd; plans to meet in April Points of Business/Discussion:

- TIP/STIP Updates Needed
- FY 2025 UPWP
- o City of Asheville hired Hendrickson Consulting to assist with grant management

Hellbender Trail Stakeholder Group/Regional Trail Forum Updates- met on November 30th; next meeting TBD.



MPO Studies Status

Study	Managing Entity	Year Programmed	Status
Reed Creek Greenway Feasibility Study	City of Asheville	2023	Underway
2050 Socio-Economic Projections	FBRMPO	2023	Consultant Selected; Awaiting NCDOT OIG Approval
CTP/MTP Update	FBRMPO	2024	Consultant Selected; Contracting in Progress
Safe Streets for All Regional Action Plan	FBRMPO	2024	Consultant Selected; Contracting in Progress
Patton Avenue Corridor Study	City of Asheville	2023	Underway
Ridgecrest Connector Greenway Feasibility Study	Town of Black Mountain	2023	Underway
Cane Creek Greenway Study	Town of Fletcher	2024	Agreement Being Drafted
Woodfin-Weaverville Greenway Study	Town of Woodfin	2024	Draft RFLOI Created
Buncombe County Multimodal Master Plan	Buncombe County	2024	Agreement Being Drafted
Hellbender Implementation Plan	FBRMPO	2024	Not Started
Regional ITS Plan	FBRMPO	2024	Not Started
Travel Survey/Model Upgrades	FBRMPO	2024	Not Started
Staffing & Compensation Study	LOSRC	2024	Not Started

Additional Items:

Recommended Actions: Accept the reports.



Item 6E:

Legislative Updates